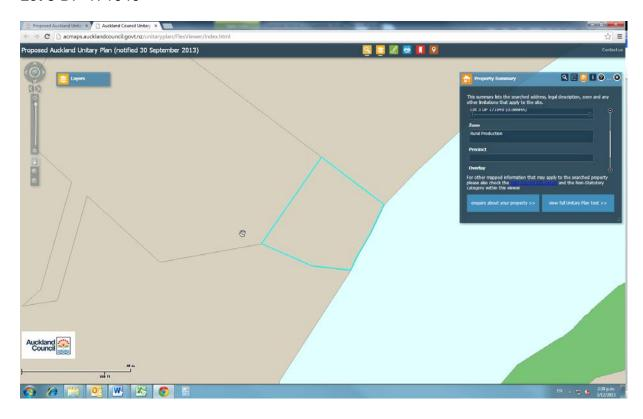
#### **Esplanade Reserves**

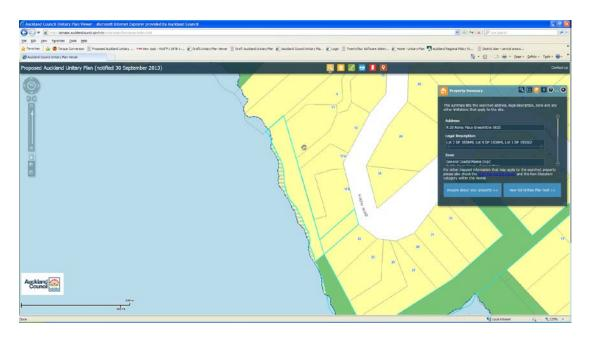
Attached Reference	Location	Relief sought
1	Lot 3 DP 171040	Rezone from Rural
		Production to public Open
		Space: Conservation
2	Lot 8 DP 183849	Rezone from General coastal
		marine/large lot residential to
		Public Open Space -
		Conservation
3	Lot 14 DP 42177	Rezone from General coastal
		marine / Rural and coastal
		settlement / Single house /
		Public Open space -
		conservation to Public Open
		Space-Conservation
4	Pt Crown Land Survey Office	Rezone from General coastal
	Plan 39785	marine and Rural Coastal to
		Public Open Space-
-	L + + O DD OOOCC	Conservation
5	Lot 3 DP 92306	Rezone from Rural Coastal
		to Public Open Space-
	L 7 DD 000 400	Conservation
6	Lot 7 DP 208492	Rezone from Single House to
		Public Open Space-
	1	Conservation
7	Lot 3 DP 197756	Rezone from Rural
		production to Public Open
	1	Space-Informal Recreation
8	Lot 4 DP 204593	Rezone from THAB to Public
		Open Space-Informal
9	Lot 3 DP 85603	Recreation Rezone from Rural
9	LOI 3 DF 63603	Production to public Open
		Space: Conservation
10	Lot 3 DP 201409	Rezone from Single House to
10	201403	Public Open Space-
		Conservation
11	Lot 3 DP 202587	Rezone from Light Industry to
		Public Open Space-
		Conservation
12	Lot 101 DP 160270	Rezone from Light industry to
		Public Open Space– Informal
		Recreation
13	Lot 11 DP 181229	Rezone from Rural
		production to Public Open
		Space-Conservation
14	Lot 3 DP 207854	Rezone from Rural Coastal
		settlement to Public Open
		Space-Conservation
15	Lot 3 DP 173343	Rezone from Rural
		production to Public Open
		Space-Conservation
16	Lot 2 DP 146368	Rezone from Single House to
		Public Open Space-
		Conservation
17	Lot 2 DP 178971	Rezone from Mixed housing
		suburban to Public Open
	•	

		Space Zone – Conservation
18	Lot 2 DP 191545	Rezone from Single House to Public Open Space Zone – Conservation
19	Lot 11 DP 200427	Rezone from Mixed housing suburban to Public Open Space Zone – Conservation
20	Lot 3 DP 185313	Rezone from Single House to Public Open Space Zone – Conservation
21	Section 5 SO 69908	Rezone from Mixed rural to Public Open Space Zone – Conservation
22	Lot 5 DP 165102	Rezone from Rural coastal to Public Open Space Zone – Conservation
23	Lot 32 DP 183612	Rezone from Mixed housing suburban to Public Open Space Zone – Conservation
24	Lot 15 DP 42177	Rezone from Rural and coastal settlement to Public Open Space Zone – Conservation
25	Crown Land Survey Office Plan 44539	Rezone from General coastal marine and Rural coastal to Public Open Space Zone – Conservation
26	Lot 2 DP 112913	Rezone from Light Industry to Public Open Space- Conservation
27	Lot 7 DP 150070	Rezone from General coastal marine / Rural and coastal to Public Open Space Zone – Conservation
28	Lot 30 DP 20759	Rezone from General Coastal Marine, Coastal Transition, Rural and Coastal settlement to Public Open Space Zone – Conservation
29	Lot 10 DP 141998	Rezone from Rural production to Public Open Space Zone – Informal Recreation
30	Lot 2 DP 210807	Rezone from Countryside Living to Public Open Space- Conservation
31	Lot 2 DP 210944	Rezone from Rural coastal to Public Open Space Zone – Informal Recreation
32	Lot 2 DP 209492	Rezone from Rural Coastal and General coastal marine to Public Open Space Zone – conservation
33	Lot 5 DP 324368	Rezone from Single House to Public Open Space- Conservation
34	Lot 4 DP 190692	Rezone from Light Industry to Public Open Space- Conservation

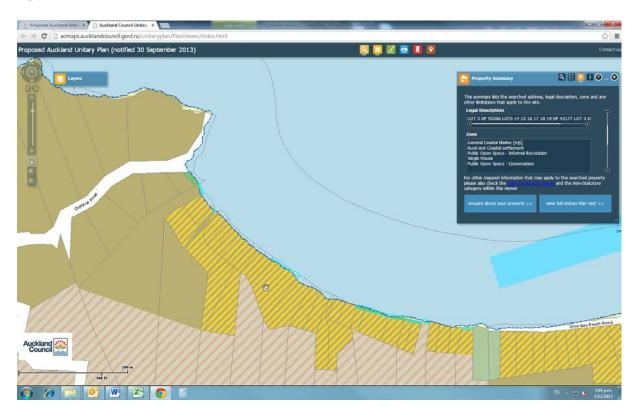
25	1 at 2 DD 242225	Domana from Direct
35	Lot 2 DP 342285	Rezone from Rural
		Production to public Open
22		Space: Conservation
36	Section 6 SO 399463	Rezone from Light Industry to
		Public Open Space-Informal
		recreation
37	Lot 4 DP 162358	Rezone from Single House to
		Public Open Space-Informal
		recreation
38	Lot 3 DP 400205	Rezone from Mixed rural to
		Public Open Space Zone –
		Informal Recreation
39	Section 1 SO 410328	Rezone from Mixed housing
		suburban to Public Open
		Space Zone – Conservation
40	Lot 3 DP 407577	Rezone from Light Industry to
40	2010 01 407017	Public Open Space-
		Conservation
41	Section 3 SO 423050	Rezone from Mixed housing
71	Geoffort 3 30 423030	
		suburban to Public Open
40	Caption 4 CO 400040	Space Zone – Conservation
42	Section 1 SO 436643	Rezone from Mixed housing
		suburban to Public Open
10	10 " 100 1105=:	Space Zone – Conservation
43	Section 4 SO 443351	Rezone from Mixed housing
		suburban to Public Open
		Space Zone – Conservation
44	Lot 3 DP 448541	Rezone from THAB to Public
		Open Space Zone – Informal
		Recreation
45	Lot 2 DP 455590	Rezone from Single House to
		Public Open Space-
		Conservation
46	Section 2 SO 458825	Rezone from Mixed housing
		suburban to Public Open
		Space Zone – Informal
		Recreation
47	Lot 10 DP 177081	Rezone from Mixed housing
		suburban to Public Open
		Space Zone – Informal
		Recreation
		1.5515411011
48	Lot 1 DP 155254	Rezone from Single house to
		Public Open Space Zone –
		Informal Recreation
49	Crown Land Survey Office	Rezone from Rural coastal to
T	Plan 37229	Public Open Space-
	I Idli 3/223	Conservation
50	Lot 254 DD 24400	
50	Lot 254 DP 31409	Rezone from General
		Coastal Marine and Single
		House to Public Open Space
		Zone – Conservation



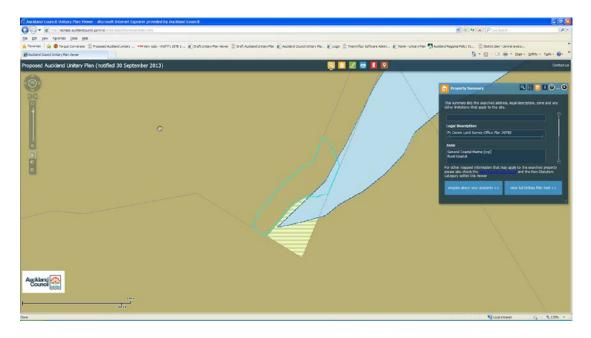
## Lot 8 DP 183849

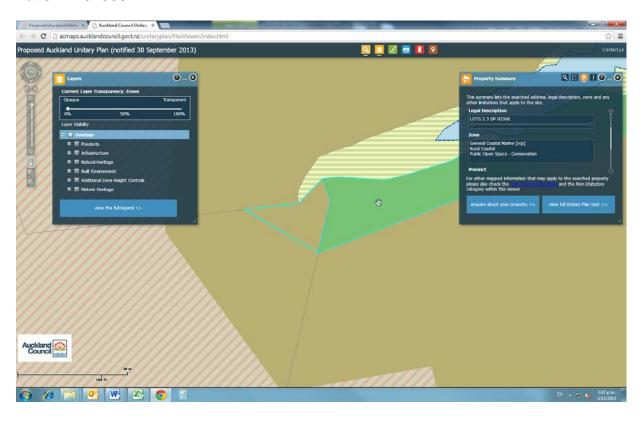


## Lot 14 DP 42177

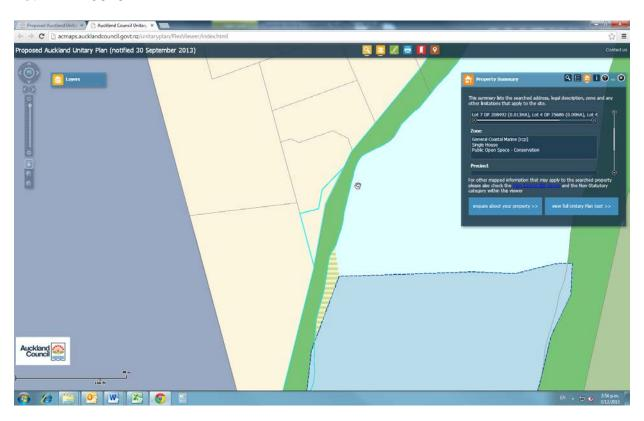


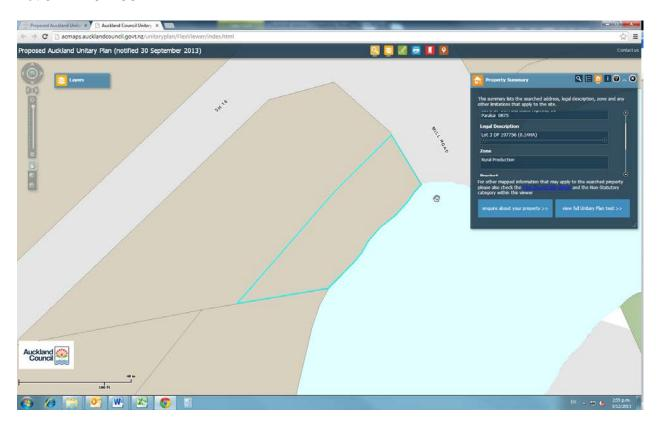
## Pt Crown Land Survey Office Plan 39785



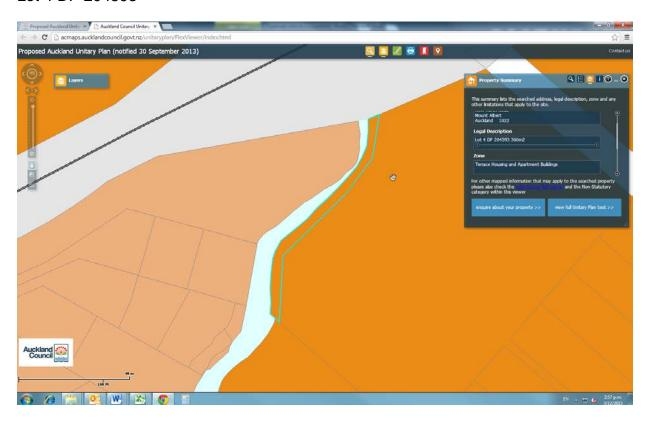


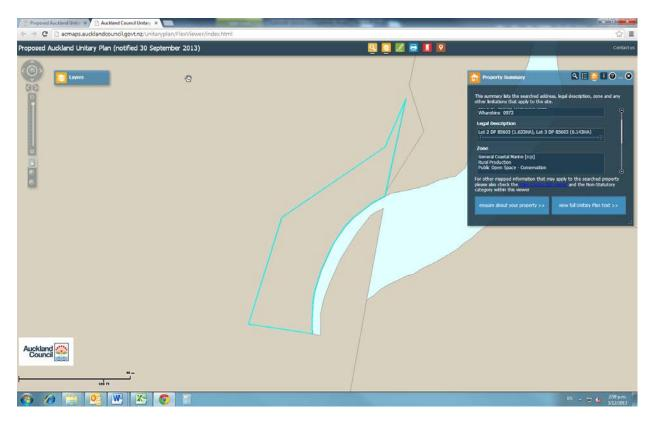
#### Lot 7 DP 208492

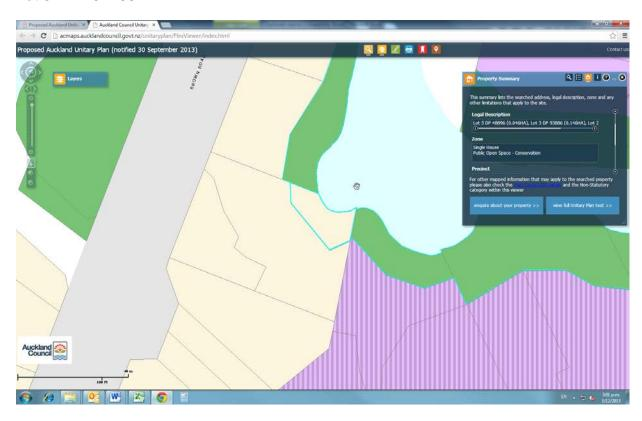


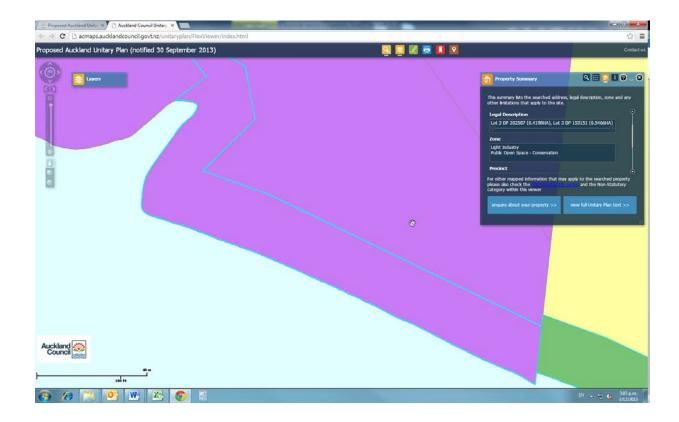


## Lot 4 DP 204593

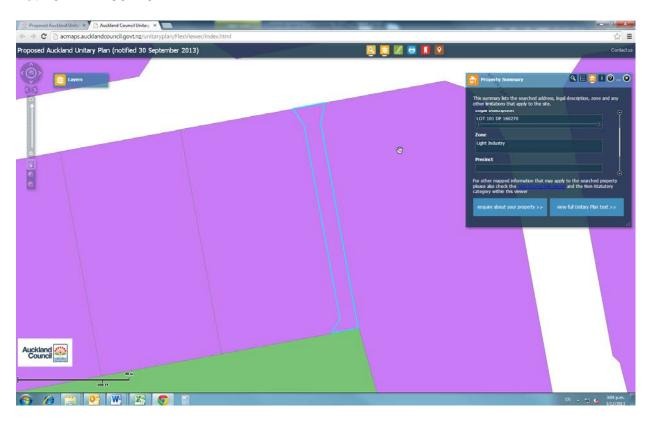




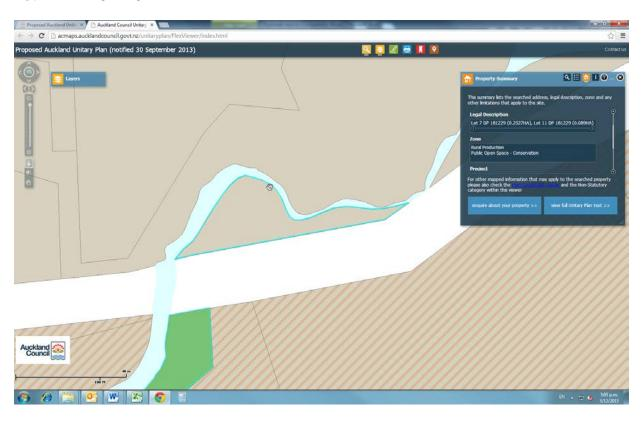


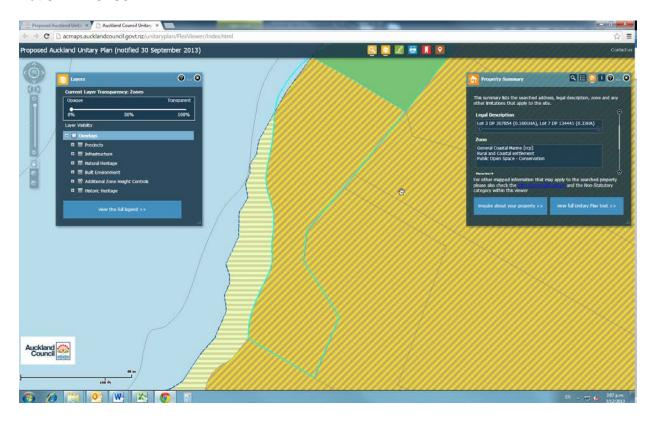


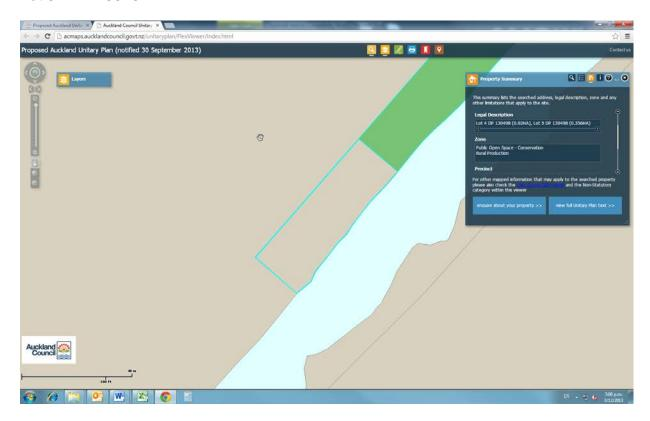
#### Lot 101 DP 160270

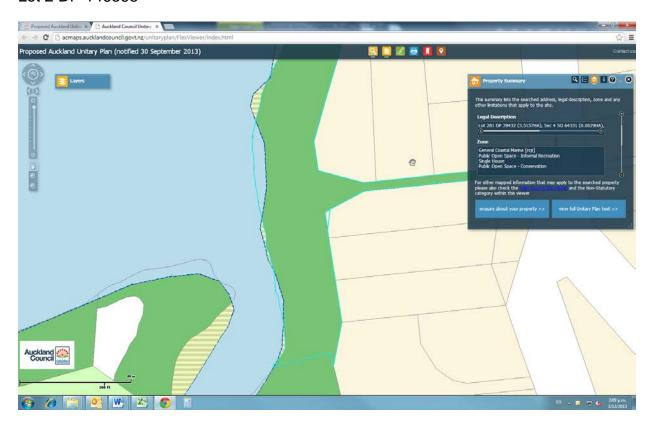


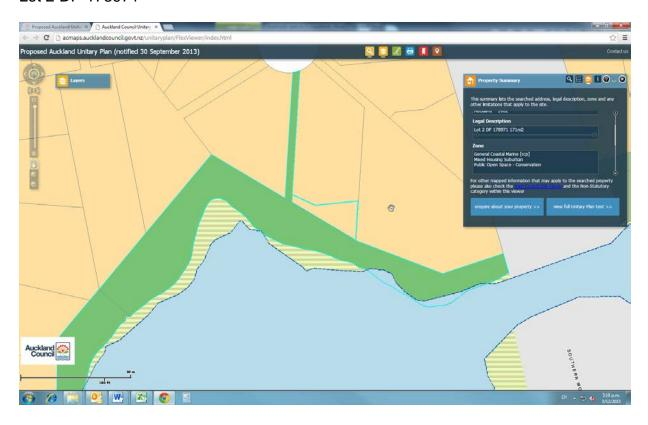
#### Lot 11 DP 181229

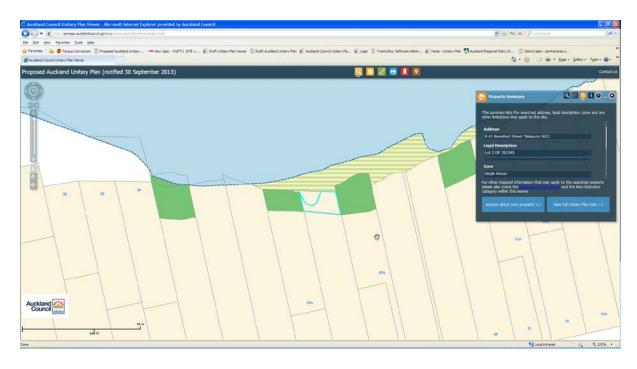




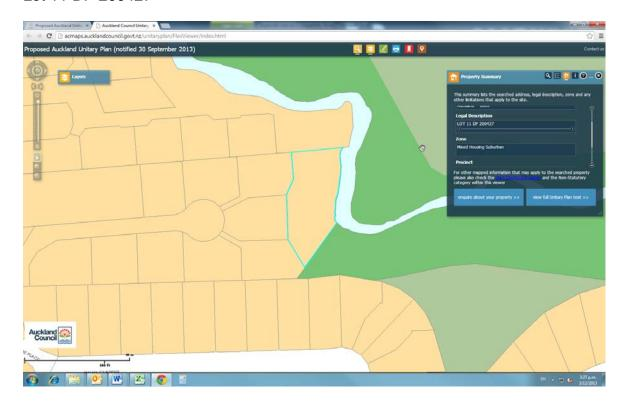


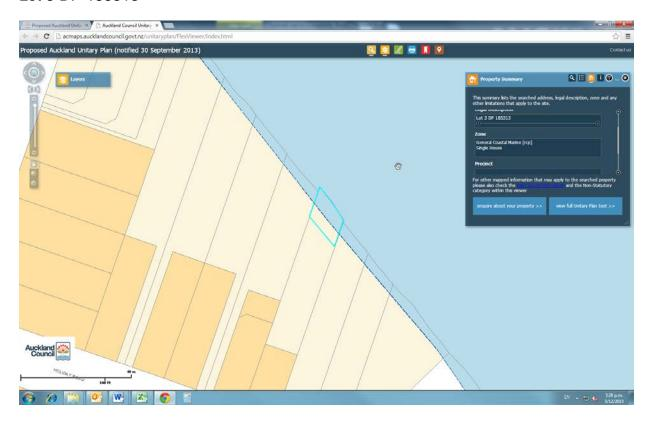




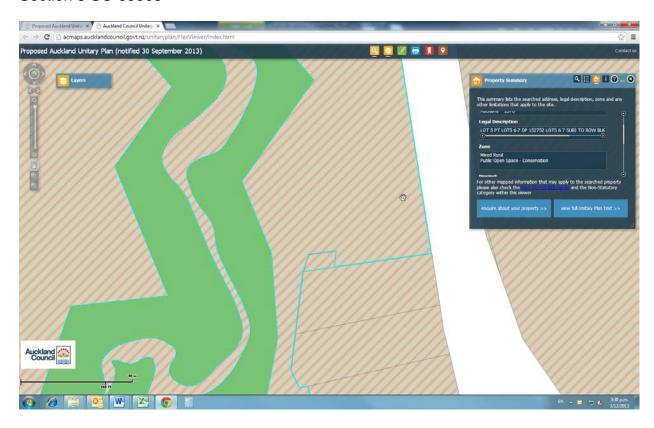


#### Lot 11 DP 200427

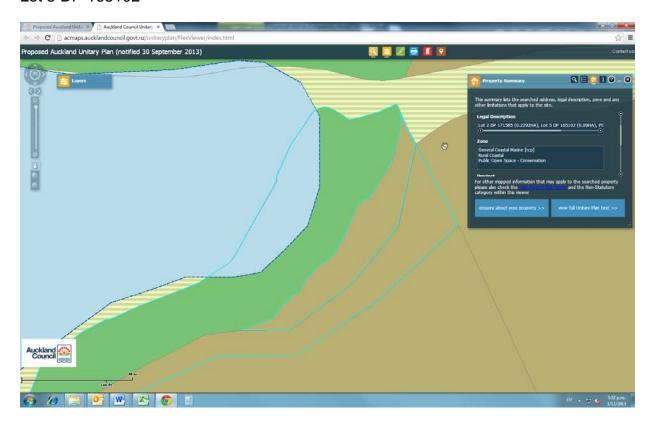


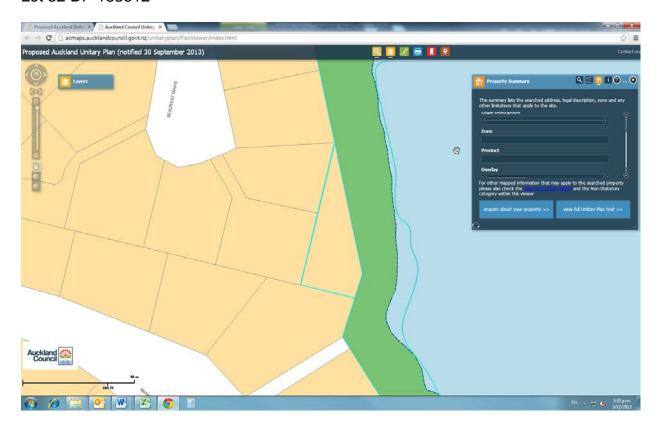


#### Section 5 SO 69908

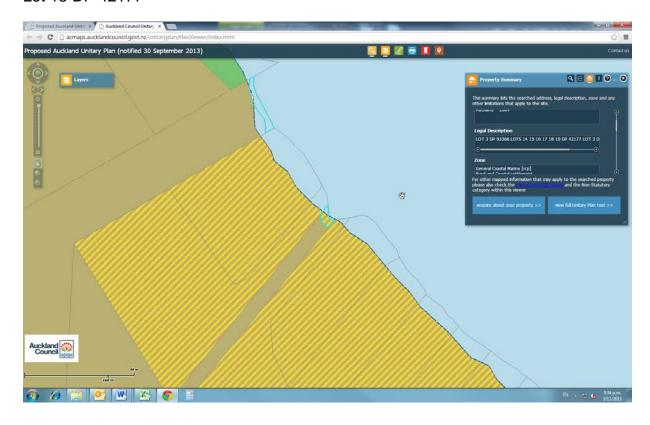


#### Lot 5 DP 165102

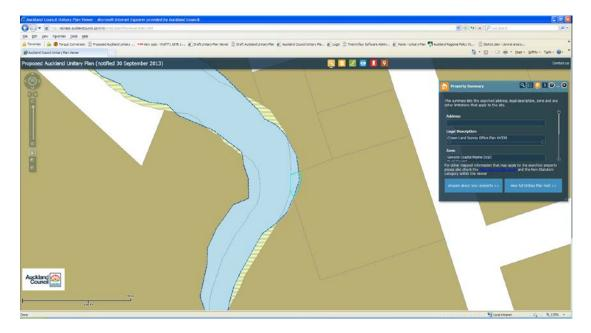


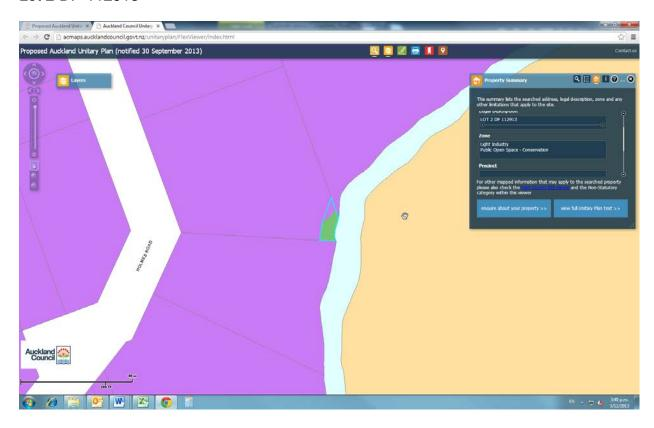


#### Lot 15 DP 42177

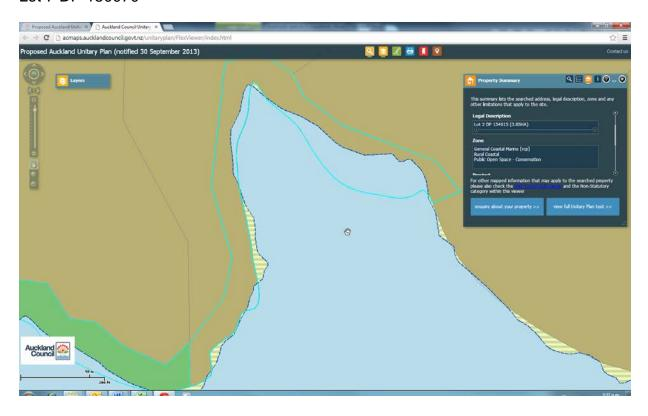


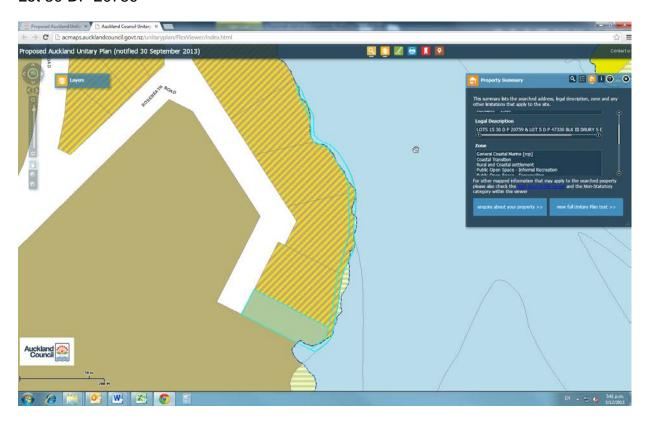
## Crown Land Survey Office Plan 44539



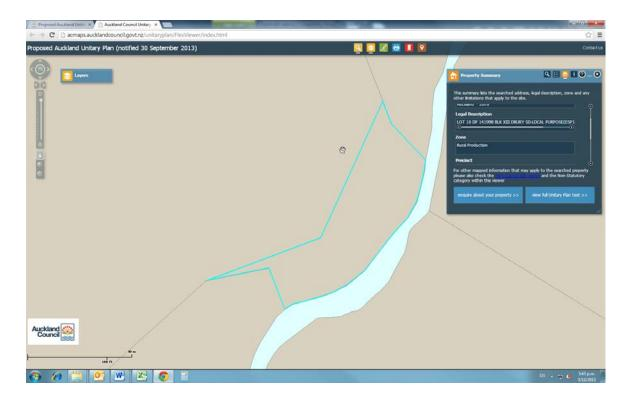


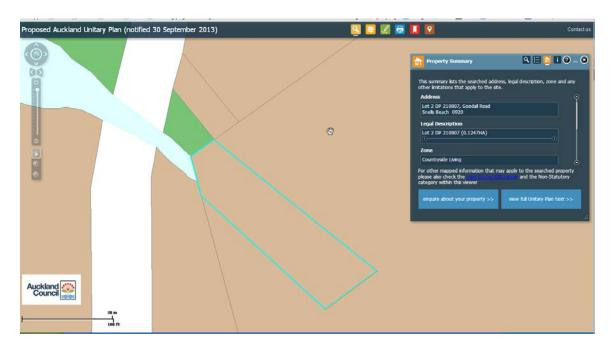
#### Lot 7 DP 150070

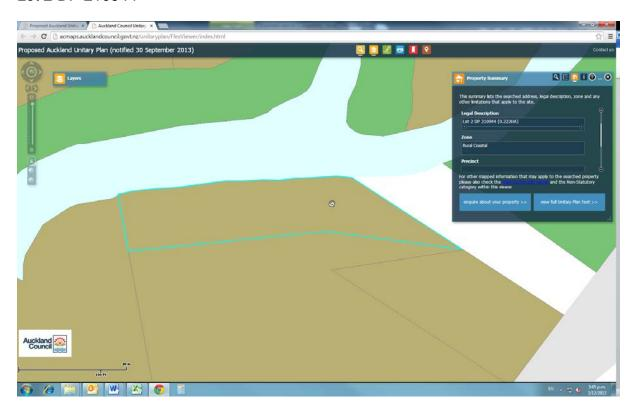


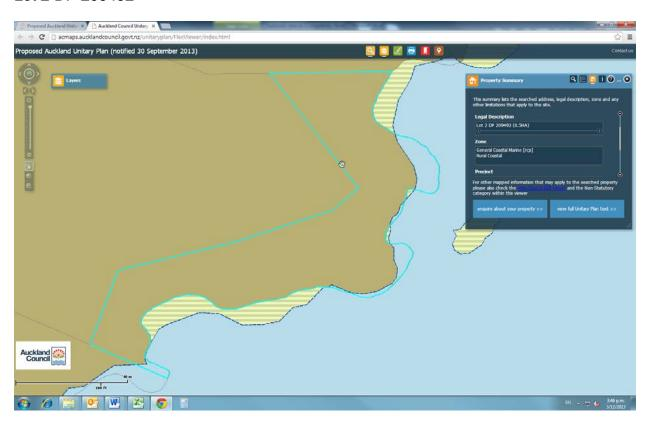


### Lot 10 DP 141998

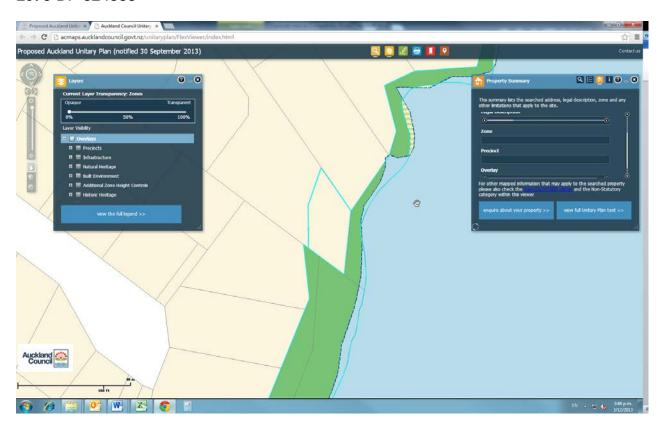




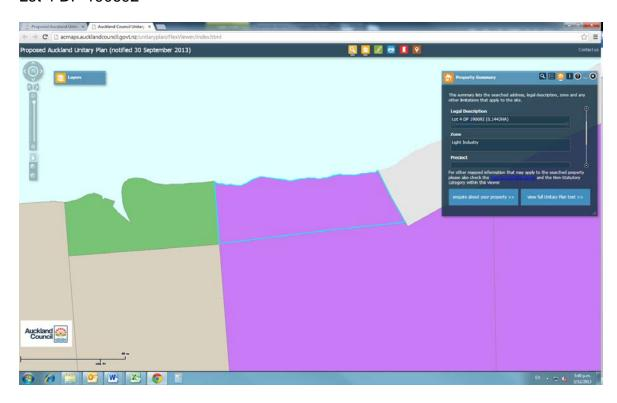




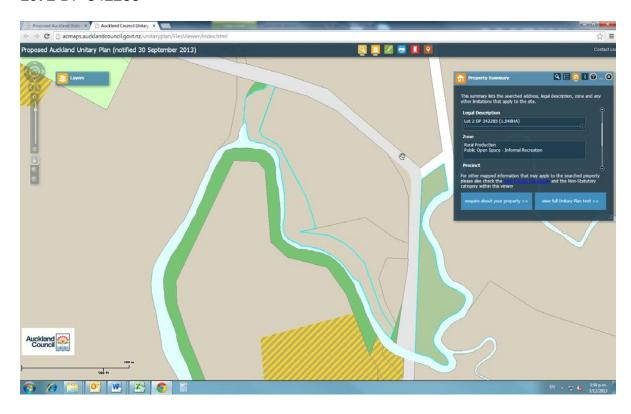
#### Lot 5 DP 324368



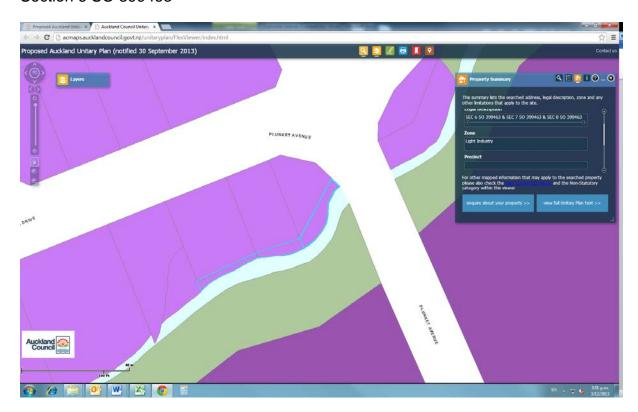
### Lot 4 DP 190692



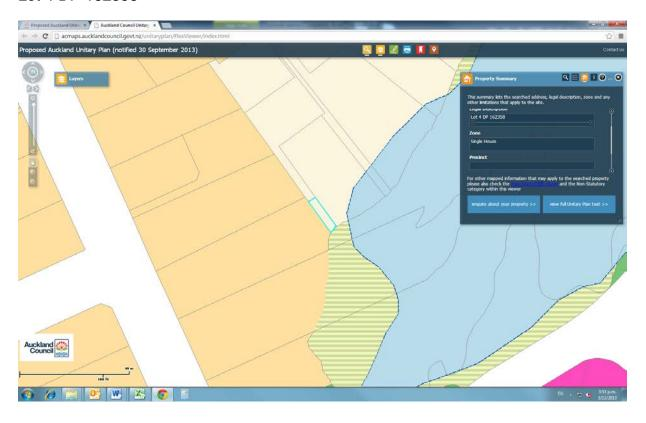
### Lot 2 DP 342285



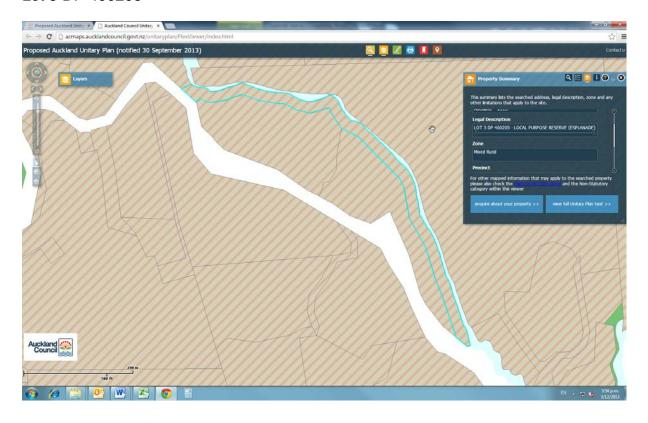
### Section 6 SO 399463



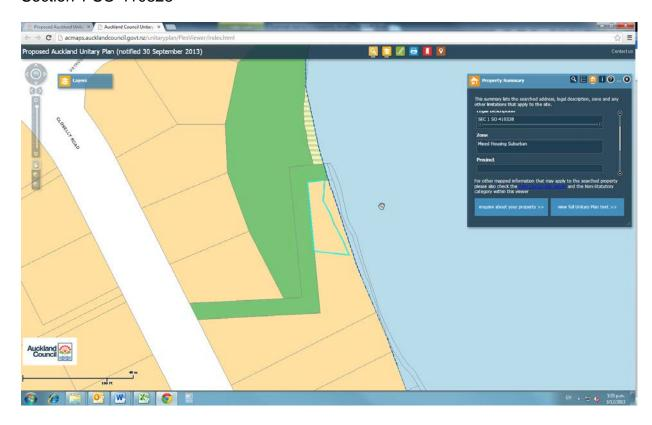
### Lot 4 DP 162358



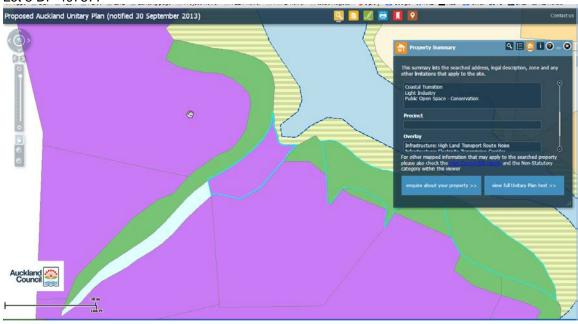
### Lot 3 DP 400205



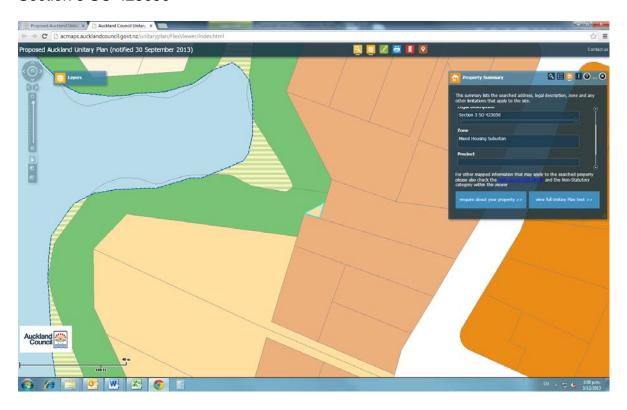
### Section 1 SO 410328



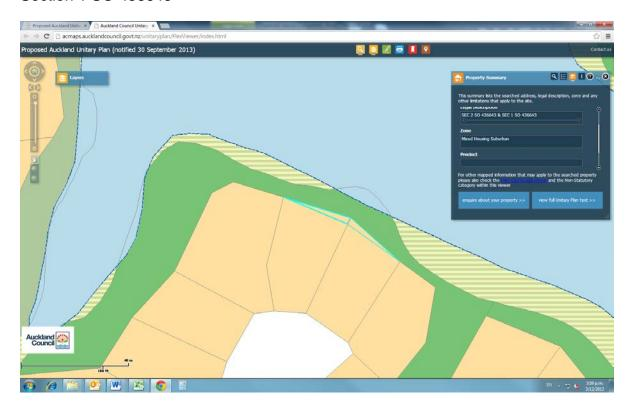
### Lot 3 DP 407577



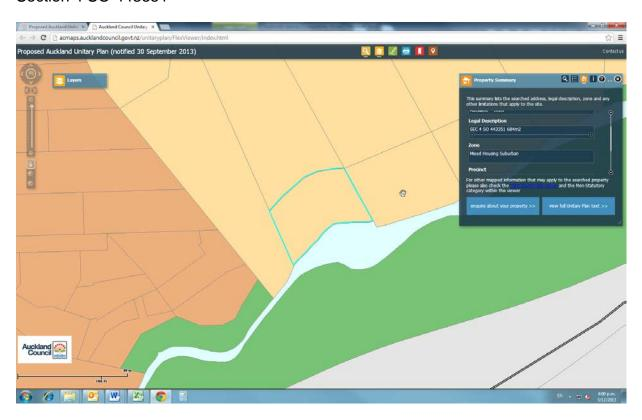
### Section 3 SO 423050



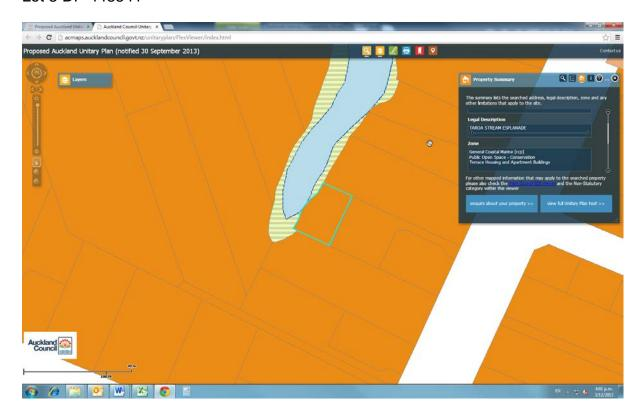
### Section 1 SO 436643



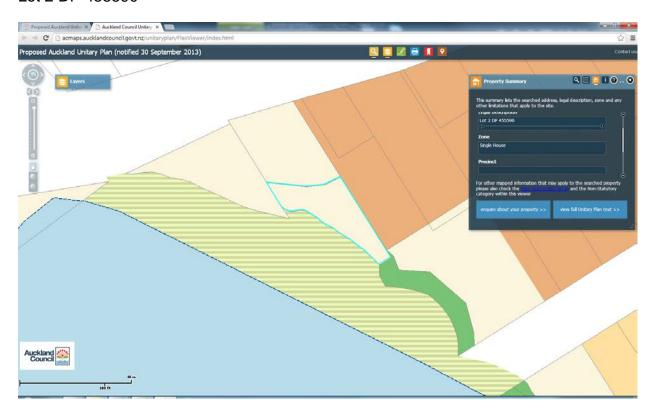
### Section 4 SO 443351



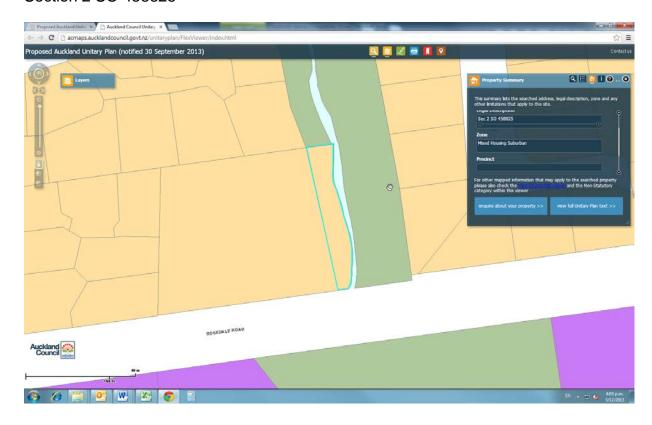
### Lot 3 DP 448541



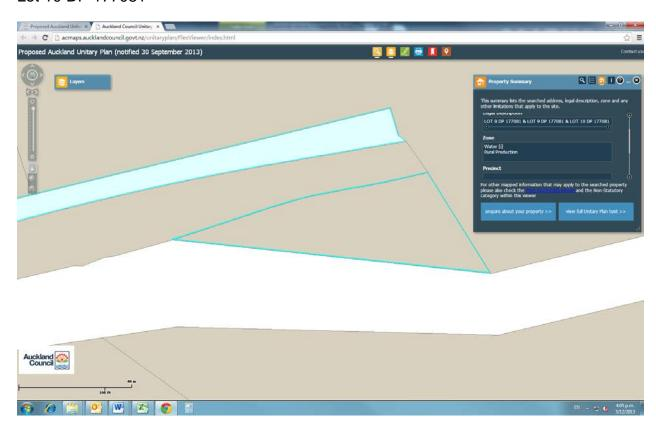
### Lot 2 DP 455590



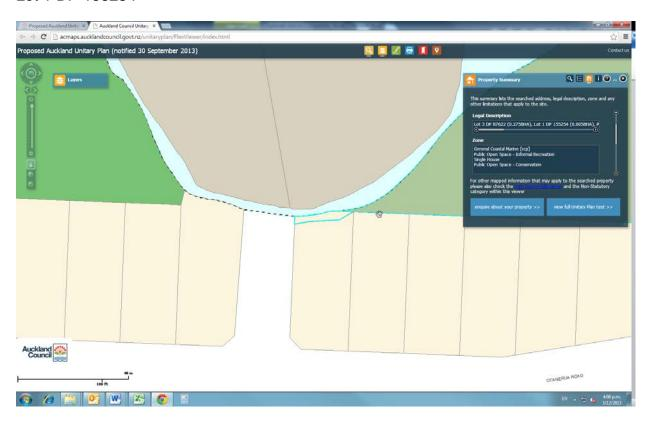
### Section 2 SO 458825



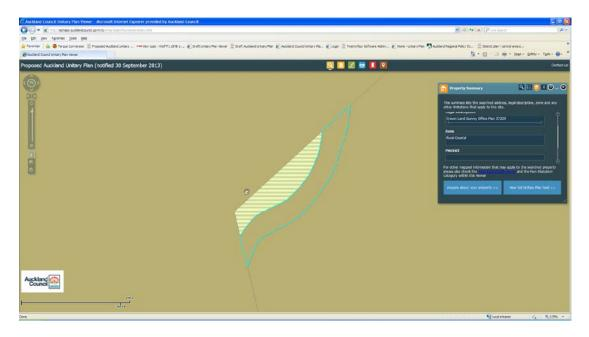
### Lot 10 DP 177081



### Lot 1 DP 155254



# Crown Land Survey Office Plan 37229



### Lot 254 DP 31409

